Alaska Plan – Middle Mile Filing Update for 2019

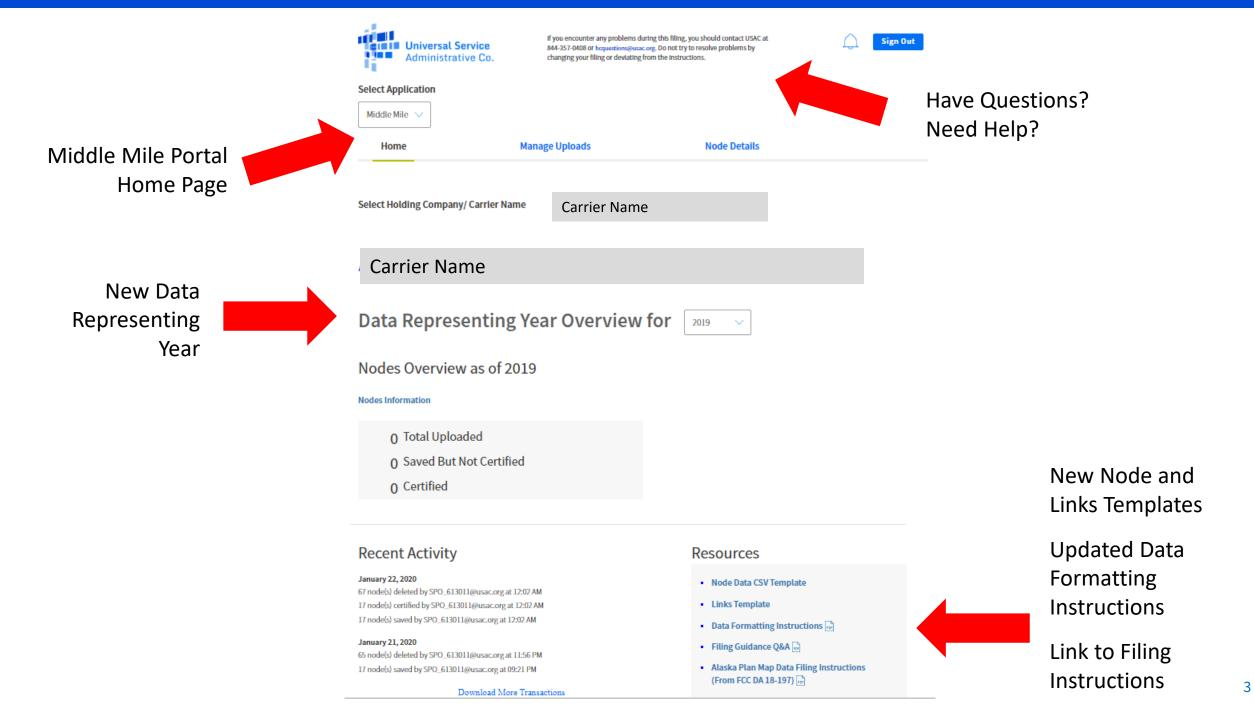
February 12, 2020

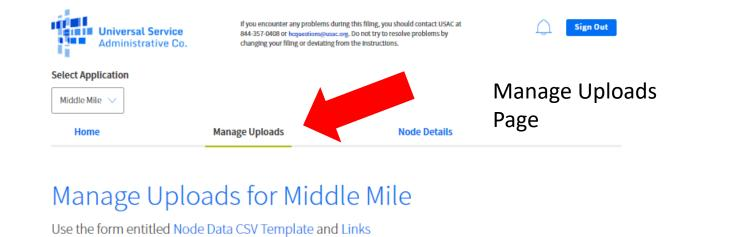


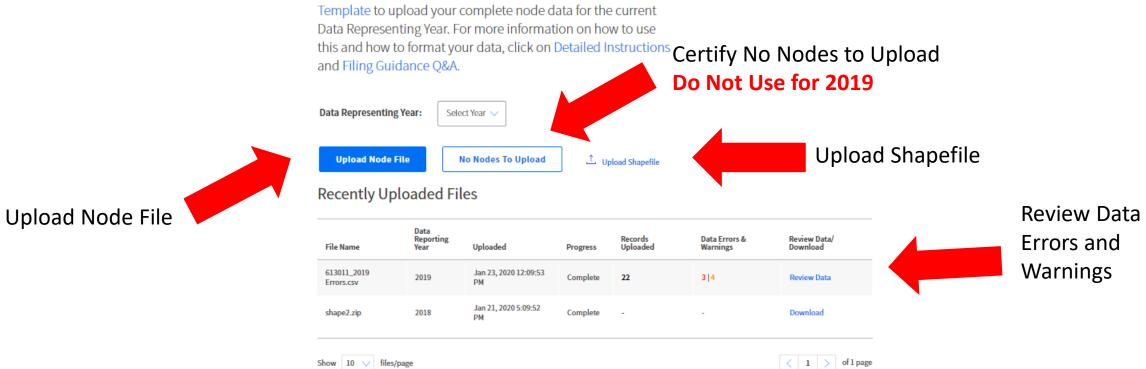
Middle Mile Changes for 2019 Filing

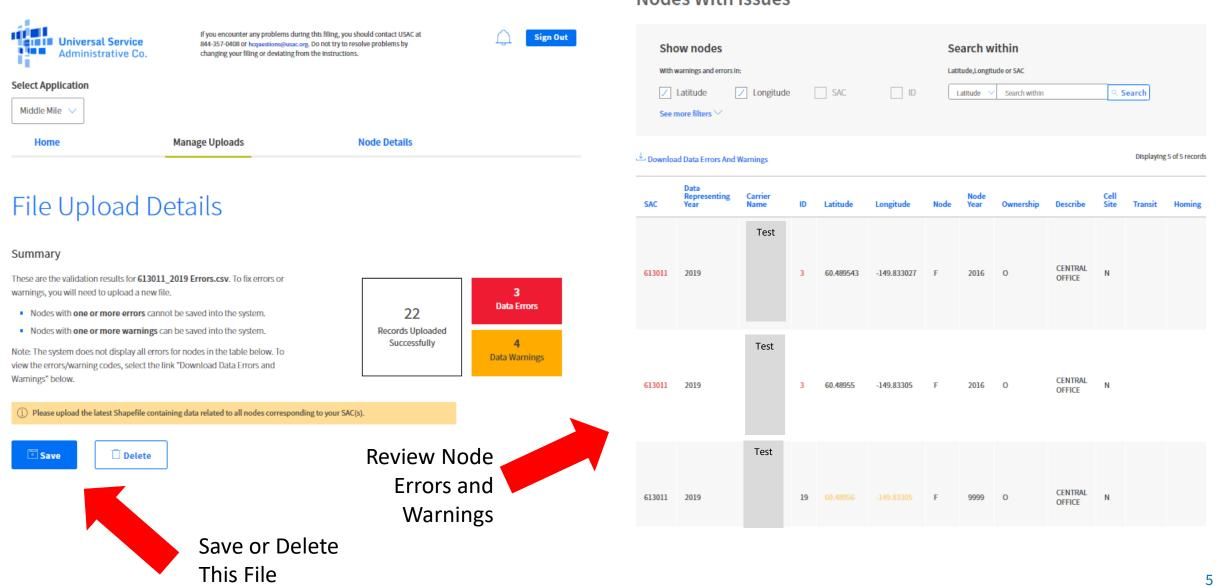
There have been a number of changes to the Middle Mile portal for the 2019 filing period ending March 2nd, 2020

- New Node Data CSV Template and New Links Shapefile Template
- Data Representing Year versus Node Year
- Node ID
- File Complete Network Data
- Upload New Node Files to Correct Errors
- Node Certification
- Single Administrative SAC for Filing
- Authorized Portal Users





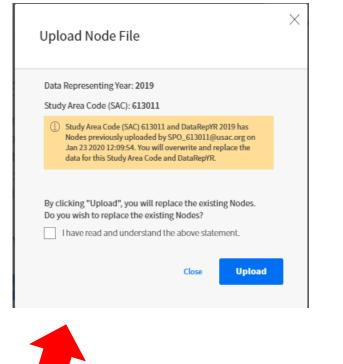




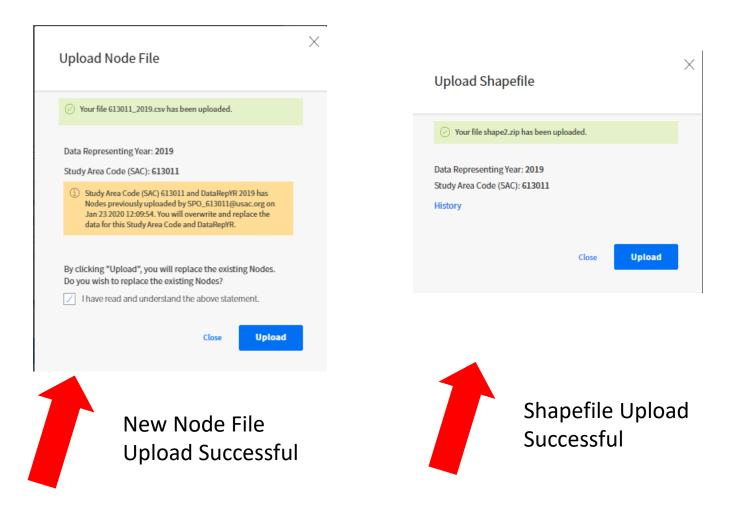
Nodes With Issues

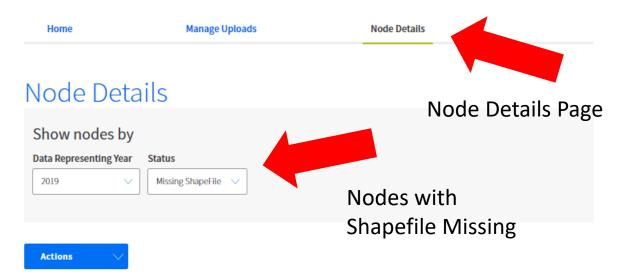
Sample Error Log

	A	В	C D)	Е	F	G	Н	1	J	K	L	М	N	0
1	Row*	SAC*	DataRepYI Carrier N	Name*	ID*	Latitude*	Longitude*	Node*	Node Year	Ownership*	Describe*	Cell Site*	Transit	Homing	Error(s)/Warning(s)
2	3	613999	2019 Test		3	60.489543	-149.833027	F	2016	0	CENTRAL OFFICE	N			DUPLICATE_NODE_IN_FILE
3	18	613999	2019 Test		3	60.48955	-149.83305	F	2016	0	CENTRAL OFFICE	N			DUPLICATE_NODE_IN_FILE
4	20	613999	2019 Test		19	60.48956	-149.83305	F	9999	0	CENTRAL OFFICE	N			LAT_DECIMAL_EQL_5_DIGITS;LON_DECIMAL_EQL_5_DIGITS
5	21	613999	2019 Test		20	60.48955	-149.83305	F	2020	0	CENTRAL OFFICE	Ν			LAT_DECIMAL_EQL_5_DIGITS;LON_DECIMAL_EQL_5_DIGITS
6	22	613999	2019 Test		21	38.898738	-77.028482	F	2014	0	CENTRAL OFFICE	N			LOC_UNFUNDED_CB_FUND
-															



Warning -Uploading a New Node File will Replace the Previous File





Displaying 10 of 17 records

SAC	ID	Uploaded On	Latitude	Longitude	Node	Node Year	Describe	Shapefile
613011	1	01/28/2020	60.489541	-149.833027	F	2014	CENTRAL OFFICE	
613011	2	01/28/2020	60.489542	-149.833027	F	2015	CENTRAL OFFICE	
613011	3	01/28/2020	60.489543	-149.833027	F	2016	CENTRAL OFFICE	
613011	4	01/28/2020	60.489544	-149.833027	F	2017	CENTRAL OFFICE	
613011	5	01/28/2020	60.489545	-149.833027	F	2018	CENTRAL OFFICE	
613011	6	01/28/2020	60.489546	-149.833027	F	2019	CENTRAL OFFICE	
613011	7	01/28/2020	60.489547	-149.833027	F	2020	CENTRAL OFFICE	

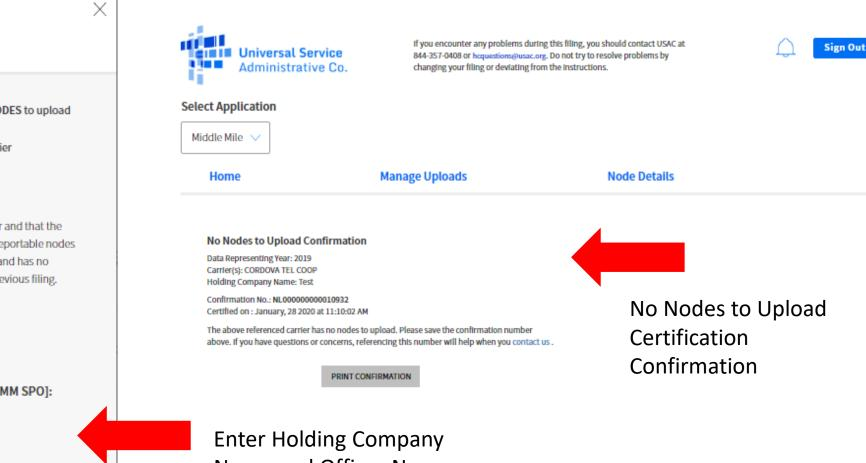
HomeMange UploadsNode DetailsShow nodes by
Data Representing YearStatusNodes Not
Certified with
Shapefile
Uploaded

Actions

Displaying 10 of 17 records

SAC	ID	Uploaded On	Latitude	Longitude	Node	Node Year	Describe	Shapefile
613011	1	01/28/2020	60.489541	-149.833027	F	2014	CENTRAL OFFICE	
613011	2	01/28/2020	60.489542	-149.833027	F	2015	CENTRAL OFFICE	
613011	3	01/28/2020	60.489543	-149.833027	F	2016	CENTRAL OFFICE	
613011	4	01/28/2020	60.489544	-149.833027	F	2017	CENTRAL OFFICE	
613011	5	01/28/2020	60.489545	-149.833027	F	2018	CENTRAL OFFICE	
613011	6	01/28/2020	60.489546	-149.833027	F	2019	CENTRAL OFFICE	
613011	7	01/28/2020	60.489547	-149.833027	F	2020	CENTRAL OFFICE	

For 2019 All Carriers Must Report Node and Links Data **Do Not Certify No Nodes To Upload**



No Nodes To Upload

You are indicating to USAC that you have NO NODES to upload for this Data Representing Year:2019

I certify that I am an officer of the reporting carrier

613011 - INTERIOR TEL CO INC

I certify that I am an officer of the reporting carrier and that the reporting carrier did not deploy to or create any reportable nodes and links between January 1, and December 31, and has no improvements to estimated accuracy from the previous filing.

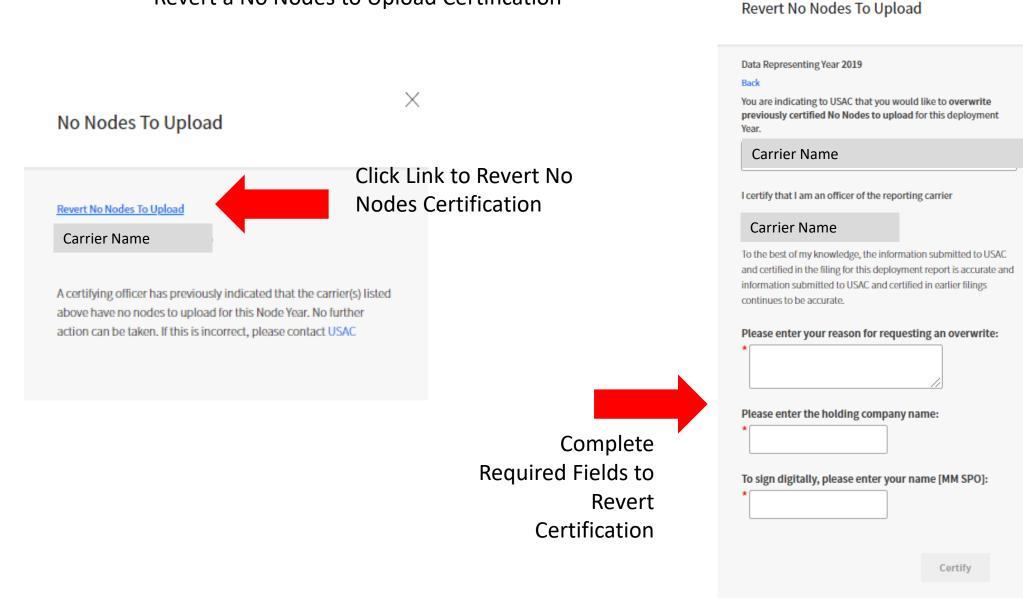
Please enter the holding company name:

To sign digitally, please enter your name [MM SPO]:

Certify

Name and Officer Name to Enable Certify Button

Revert a No Nodes to Upload Certification



Х

	Α	В	С	D	E	F	G	Н	I	J	К	L	М
1	SAC*	DataRepYR*	Carrier Name*	ID*	Latitude*	Longitude*	Node*	Node Year*	Ownership*	Describe*	Cell Site*	Transit	Homing
2	619013	2018	Test	1	60.48954	-149.833027	F	2014	0	CENTRAL OFFICE	N		
3	619013	2018	Test	2	60.49356	-149.823834	F	2014	0	LIBRARY	N		
4	619013	2018	Test	3	60.494964	-149.808847	F	2014	0	SCHOOL	N		
5	619013	2018	Test	4	64.744397	-156.877481	F	2014	0	OTHER	N		
6	619013	2018	Test	5	64.744303	-156.876673	F	2014	0	COMMUNITY ANCHOR INSTITUTION	N		
7	619013	2018	Test	6	64.741546	-156.888116	F	2014	0	EARTH STATION	N		
8	619013	2018	Test	7	64.740113	-156.952461	F	2014	0	CENTRAL OFFICE	N		
9	619013	2018	Test	8	64.738981	-156.88796	В	2013	N	MICROWAVE REPEATER	N		
10	619013	2018	Test	9	64.738953	-156.887941	F	2014	0	CELL SITE	Υ		
11	619013	2018	Test	10	60.487616	-149.367886	F	2014	0	SCHOOL	N		
12	619013	2018	Test	11	60.486589	-149.365635	F	2014	0	POINT OF PRESENCE	N	640	
13	619013	2018	Test	12	61.231614	-149.87442	F	2015	N	POINT OF PRESENCE	N		
14	619013	2018	Test	13	60.487279	-149.370998	F	2014	0	OTHER	N		
15	619013	2018	Test	14	60.532626	-149.534468	F	2014	0	CELL SITE	Υ		
16	619013	2018	Test	15	60.532626	-149.534468	M	2016	N	MICROWAVE REPEATER	N		

Sample Node Data CSV Template

Refer to Data Formatting Instructions for Assistance

TIPS FOR USING THE SYSTEM

Some tips for helping you when navigating the Middle Mile Portal

- Uploading Node data after "No Nodes To Upload"
- Closing Upload Node file dialog box
- Node Validations for DataRepYR
- Links Shapefile Notifications
- Uploading Links Shapefile after Node Certification

HUBB Resources

For more information about the HUBB,

please visit the HUBB Resources Page on the High Cost Website: <u>http://www.usac.org/hc/tools/hubb.aspx</u>

Resources include:

Links to FCC Public Notices and Orders FAQs, Data Formatting Instructions A Guide to Geolocation Practices

For filing-requirement questions and clarifications contact: Matt Warner or Ben Freeman, <u>akplan@fcc.gov</u>, 202-418-0247.